AMENITY CENTER FEATURES -

Community

Garden

Shared Chicken Coop

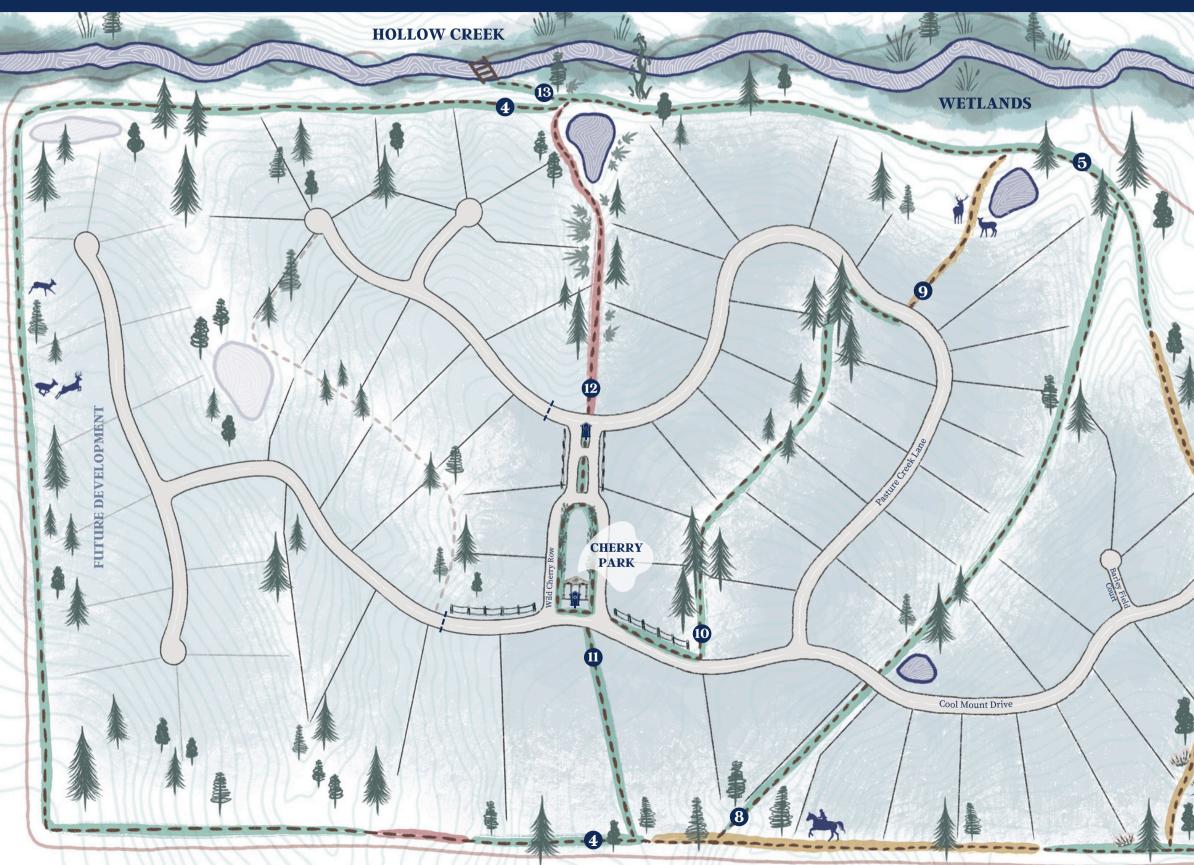


Grove

Peach & Pecan

Equestrian Training Arena







ANDERSON FARMS TRAIL MAP

2

3

AMENITY CENTER

FILLIPLE

XIII

七十日)

14


WOODSIDE & THE RESERVE CLUB 1.5 mi

ANDERSON

POND

HOLLOW CREEK NATURE PRESERVE

> FUTURE DEVELOPMENT



EASY MODERATE DIFFICULT

*trail routes are subject to change

lowest/highest elevation: 210 ft/420 ft | 12.28 mi total

Trail Key \bullet D = Dog E = Equestria	$an \mid H = Hiking$
--	----------------------

TRAIL NAME	LENGTH (ONE-WAY)	TRAIL USES
TRIGGER TRAIL	0.44 mi	D/E/H
2 NORTH PECAN TRAIL	0.29 mi	D/E/H
3 EAST DOGWOOD TRA	IL 0.29 mi	D/E/H
SOUTH BOUNDARY TR	AIL 1.38 mi	D/E/H
6 WEST MILL CREEK TRA	IL 0.28 mi	н
6 RED BARN TRAIL	0.56 mi	D/E/H
2 LAUREL TRAIL	0.65 mi	D/E/H
8 SUNDER TRAIL	0.18 mi	D/E/H
9 DEER TRAIL	0.46 mi	D/H
TRIPLE PINE TRAIL	0.38 mi	D/E/H
CHERRY LANE TRAIL	0.31 mi	D/E/H
FERN TRAIL	0.48 mi	D/H
OLD DAM TRAIL	0.08 mi	D/E/H
HOLLOW CREEK TRAIL	4.4 mi	D/E/H


HIKING TRAIL RULES

- Stay on Marked Trails: For your safety and to preserve the beauty of our natural surroundings, stay on designated paths within the Property Line.
- Leave No Trace: Help us maintain the beauty of our trails! Carry out what you carry in, and bring doggy bags and a leash for your furry friends.
- No Motorized Vehicles: Trails are for walking and riding only; motorized vehicles are not allowed unless otherwise requested.
- **Be Prepared:** Use caution when hiking, carry water, wear appropriate footwear, and be aware of your surroundings. If hiking alone, tell someone where you are going!
- Yield to Riders: For your safety, step off the trail and yield to riders to avoid startling horses.
- Respect Wildlife: Observe from a distance and refrain from feeding or disturbing animals.

ANDERSON FARMS

(803)-643-4653 info@andersonfarmsaiken.com

AndersonFarmsAiken.com



Curious about our local wildlife? Scan the QR code below to learn more on our website!





4 6 6

7

 \mathbf{m}

P

14

TRAIL DESCRIPTIONS

Trigger Trail: A charming neighborhood trail starting at the intersection of Red Barn Trail and our Community Center, guided with easements into Hollow Creek Land Preserve.

North Pecan Trail: Featuring riding easements alongside Anderson Road for equestrian riders, this trail passes through the community Pecan Grove and leads into Hollow Creek Land Preserve.

East Dogwood Trail: Wander through a canopy of fragrant dogwoods and other flowering trees, including wild Magnolias Trees, Eastern Redbuds, and flowering Pear Trees.

South Boundary Trail: Ideal for the adventurous hiker, this oblong trail traverses over a mile around the Southern boundary of Anderson Farms and connects to the community's Eastern trail system.

West Mill Creek Trail: Intersecting Sunder and Red Barn Trail, this half-mile path leads through the Wetlands of Hollow Creek with an offshoot leading to a hidden meadow.

<u>Red Barn Trail:</u> With a sandy upward slope leading from the Community Center towards the Wetlands near Hollow Creek, this trail travels through lush forest undergrowth and a variety of stunning native flora.

Laurel Trail: A short trek that loops around the pond next to Songbird Court and provides stunning seasonal displays of blooming mountain laurels, wild jasmine, and dogwood trees.

Sunder Trail: A scenic route that cuts across Cool Mount Drive and provides breathtaking views of the sunlit clearings, shaded groves, and verdant forests surrounding Anderson Farms.

Deer Trail: Naturally abundant with wild Blackberries and Raspberries, hikers on this trail are often lucky to spot elusive White-Tailed Deer under cover of the forest.

Triple Pine Trail: Distinguished by distinct patterns of triplet Longleaf Pine Trees, this trail is ideal for equestrians with soft, sandy soil and a wide-shouldered pathway.

Cherry Lane Trail: This trail includes gravel pathways extending around Cherry Park, featuring Yoshino Cherry Trees and a neighborhood pavilion.

Fern Trail: Leading directly from Cherry Park to the community's Western border, wind your way through a carpet of native ferns along the edges of the trail.

Old Dam Trail: Explore the remnants of a ruined dam along this short outlet peeking over Hollow Creek, providing captivating views of a densely forested stream and abandoned mill.

Hollow Creek Trail: This wandering loop wraps around Anderson Pond in Hollow Creek Land Preserve, encompassing 110-acres of natural woodland filled with indigenous flora and fauna.